TOWN OF AMHERST INDUSTRIAL DEVELOPMENT AGENCY

COST OF SERVICING/REVENUES GENERATED LAND USE STUDY

DECEMBER 2006

Fox & Company LLP

Certified Public Accountants



December 12, 2006

Board of Directors Town of Amherst Industrial Development Agency 4287 Main Street Amherst, New York 14226

Ladies and Gentlemen:

Fox & Company LLP is pleased to submit the enclosed report entitled **Cost of Servicing/Revenues Generated Land Use Study** dated December 2006. The purpose of this report is to quantify both the cost of providing local units of government services to major land use categories and the local units of government revenues attributable to major land use categories for taxable real property located within the Town of Amherst, New York.

Major land use categories are defined as:

- 1) Residential
- 2) Commercial
- 3) Open Land

The units of local government whose expenditures and revenues are incorporated into this study are as follows:

- 1) Town of Amherst
- 2) Amherst Central School District
- 3) Sweet Home Central School District
- 4) Williamsville Central School District
- 5) County of Erie
- 6) Village of Williamsville

This report presents our complete study together with conclusions. We believe that this report is sufficiently comprehensive in scope to allow you to reach an understanding of the local governmental cost/benefit relationship among residential, commercial and open land taxable real properties located within the Town of Amherst, New York.

Please contact us with any questions you may have regarding this report.

Sincerely,

tox + Company LUF

810 Sheridan Drive, Suite 100 Tonawanda, New York 14150-7870 **716.873.8400** Fax: 716.873.6959 E-mail: Info@FoxandCompanyCPA.com

TOWN OF AMHERST INDUSTRIAL DEVELOPMENT AGENCY

COST OF SERVICING/REVENUES GENERATED LAND USE STUDY

	<u>Page No.</u>
Executive Summary	1
Revenue/Expenditure Graph	2
Background Information	3
Land Use Graph	4
Procedures	5-7
Results	8
Conclusions	9
Appendices	10-18

EXECUTIVE SUMMARY

During 2006, local units of government (town, county, school and village) within the geographic boundaries of the Town of Amherst, New York expended \$573 million to provide governmental services. The Town's 2006 population, as determined by the U.S. Bureau of Census, is 117,272. This equates to \$4,886 for every person in the Town. Since \$573 million will be expended, the local governmental units must obtain a similar amount in revenues.

The purpose of this study is to quantify the \$573 million, both in terms of revenues and expenditures, into the three major land use categories: Residential, Commercial and Open Land.

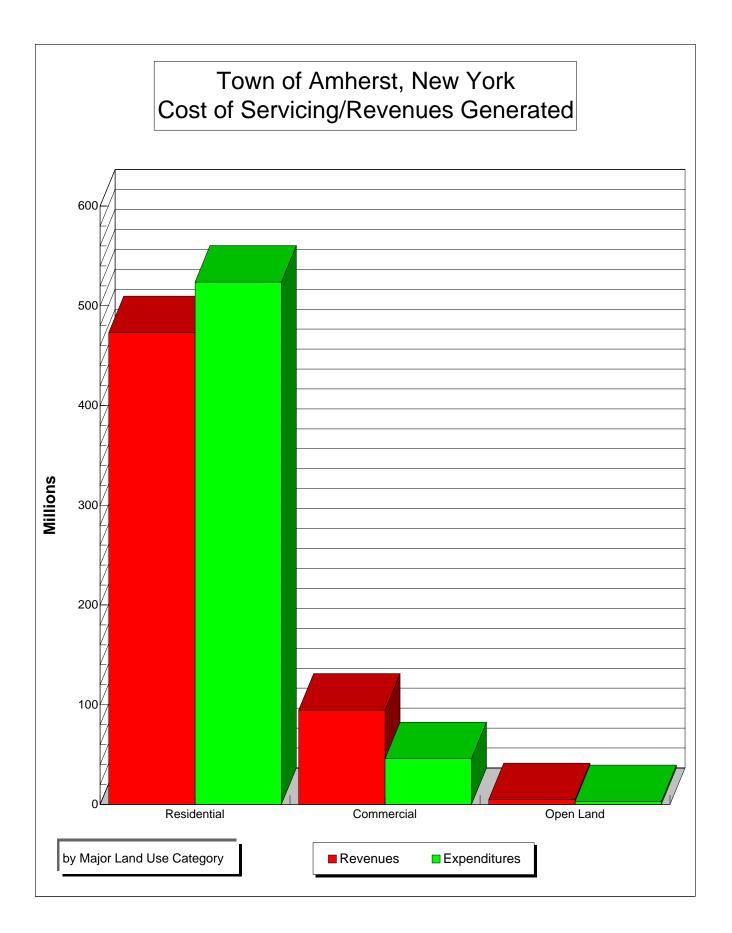
The results of the study show the following:

Land Use <u>Category</u>	<u>Revenues</u>	Percent <u>of Total</u>	<u>Expenditures</u>	Percent <u>of Total</u>	Revenues Over (Under) <u>Expenditures</u>
Residential	\$473,115,164	83%	\$523,847,739	91%	\$(50,732,575)
Commercial	94,719,042	16%	45,899,999	8%	48,819,043
Open Land	4,807,841	1%_	<u>2,894,309</u>	1%	1,913,532
	<u>\$572,642,047</u>	<u>100%</u>	<u>\$572,642,047</u>	<u>100%</u>	<u>\$ </u>

The Commercial category receives 8% of the total expenditures, while providing 16% of the revenues. Residential properties receive 91% of the expenditures, while providing 83% of the revenues. The differences in revenues and expenditures for Open Land are statistically insignificant.

Within the geographic boundaries of the Town of Amherst, the cost of providing governmental services to the residential category is subsidized by the commercial and open land categories. For every dollar of revenue attributable to residential use, \$1.11 is expended in providing services. Conversely, for every dollar of revenue attributable to commercial, only \$.48 is expended in providing services. The relationship for Open Land is that \$.60 of every dollar generated in revenue is expended in providing services.

A graphic presentation of the study findings is presented on the following page.



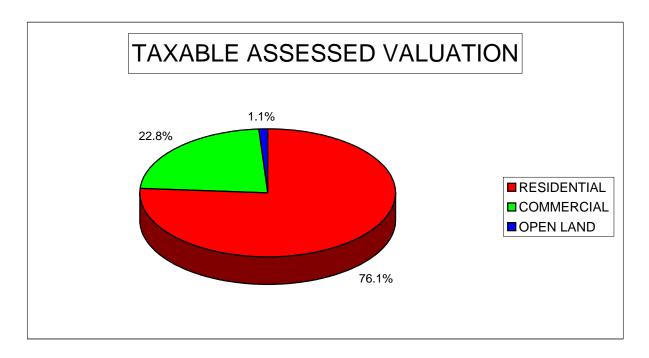
BACKGROUND INFORMATION

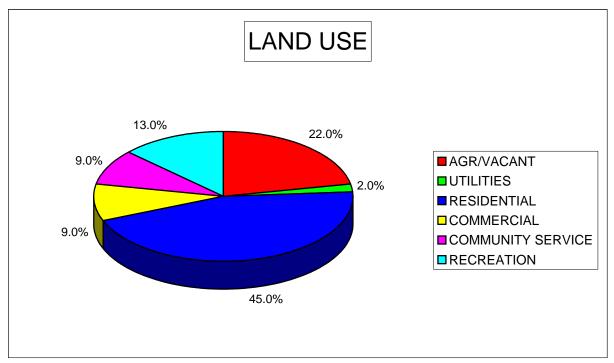
In determining appropriate land use within a municipality, one of the aspects to be considered is the financial implications that various categories of development have upon a community. From a community's financial viewpoint, it is important to know by land use category, the cost of providing local governmental services to the land use category and the revenues that the land use category will generate.

The units of local government whose expenditures and revenues are incorporated into this study are as follows:

- 1) Town of Amherst
- 2) Amherst Central School District
- 3) Sweet Home Central School District
- 4) Williamsville Central School District
- 5) County of Erie
- 6) Village of Williamsville

Throughout the study, the terms "expenditures" and "revenues" are used. These refer to "budgeted" expenditures and revenues of the above-cited local units of government. The most recent fiscal year budgets were used, i.e., for the Town of Amherst and the County of Erie, calendar year 2006; the three school districts, July 1, 2006 to June 30, 2007; the village, June 1, 2006 to May 31, 2007.





PROCEDURES

The procedures followed in developing this study are identified and discussed below:

Land Use Categorization

As shown on the Town of Amherst assessment rolls, there are nine categories of land use. For study purposes, we have consolidated the nine categories into three general categories that have a common relationship. The following chart displays the consolidation:

Land Use <u>Category</u>	<u>Residential</u>	<u>Commercial</u>	<u>Open Land</u>
1. Residential	X		
2. Commercial	Х	X	
3. Community Services (Schools, Churches, Governmental)		Х	
4. Public Services (Utilities, Telephone, Special Franchise)		Х	
5. Vacant Land			х
6. Public Parks and Conservation Lands			х
7. Recreation and Entertainment		Х	
8. Industrial		Х	
9. Agriculture			х

Many of the land uses are clearly assignable to one of the three land use categories. For example, residential is assigned to residential; industrial is assigned to commercial.

Commercial properties are assigned to both residential and commercial, depending upon the nature of the property. The Town of Amherst assessment rolls classify condominiums and apartment complexes that consist of four or more units as commercial. For study purposes, we have reclassified apartment complexes and condominiums as residential, since their primary purpose is residential in nature.

Land use categories such as public parks, agriculture (working farm land) and recreation and entertainment (i.e. private country clubs) are classified as open land.

Budget Allocations

Copies of the most recent adopted budgets were obtained from each of the local governmental units that operate within the geographic boundaries of the Town of Amherst. Since several of the local governmental units have boundaries that are not coterminous with that of the Town of Amherst, (i.e., the County of Erie and the Sweet Home Central School District) proration of their budgets was done on the basis of taxable full valuations to ascertain the portion of the budget that is applicable within the Town of Amherst.

Allocation of the revenues and expenditures contained in each of the budgets to the three major land use categories was achieved in one of three ways:

- 1) Primary direct recipient of service
- 2) Interviews
- 3) Relationship of taxable assessed valuations

The primary direct recipients of governmental service approach, is used in those instances wherein a budget item clearly is attributable to a single land use category. If the primary direct recipient is a person, the assignment is made to residential. For example, the expenditures of the three school districts are assigned to the residential land use category because neither commercial nor open land categories send children to school. The primary direct recipient of school related expenditures is the residential land use category.

In those instances where the primary direct recipient of the governmental service is more than one land use category, interviews were conducted with local government officials to ascertain an appropriate allocation of the budget item to the land use categories. For example, in the case of fire service expenditures, the number of fire calls to residential properties, commercial properties and open land serves as the basis for allocating this expenditure among the three land use categories. Presented in appendix A is a summary of governmental officials interviewed.

Where neither of the first two methods for apportioning budget items was applicable, budget allocations were made on the basis of the respective relationship of the taxable assessed valuation of the land use category. The following is the relationship of taxable assessed valuations of the three major land use categories:

Land Use <u>Category</u>	Taxable Assessed Valuation Relationship
Residential	76.10%
Commercial	22.79%
Open Land	
	<u>100.0%</u>

RESULTS

This section of the report details our findings and sets forth the various data that we accumulated. Also contained within this section is our analysis of the data.

Presented in Appendix B is a detailed analysis of the local governments budgeted revenues and the allocation of them to the three major land use categories.

Presented in Appendix C is a detailed analysis of the local governments budgeted expenditures and the allocation of them to the three major land use categories.

The data in these appendices shows the following relationships of costs expended to revenues attributable to the three major land use categories:

Land Use <u>Category</u>	<u>Revenues</u>	<u>Expenditures</u>	Revenues Over (Under) <u>Expenditures</u>	Ratio of Revenues to <u>Expenditures</u>
Residential	\$473,115,164	\$523,847,739	\$(50,732,575)	\$1.00 / \$1.11
Commercial	94,719,042	45,899,999	48,819,043	\$1.00 / \$.48
Open Land	4,807,841	2,894,309	1,913,532	\$1.00 / \$.60
	<u>\$572,642,047</u>	<u>\$572,642,047</u>	<u>\$</u>	

For those taxable real properties located in the Town of Amherst, New York, the cost of providing services to the residential land use category by local governments is more than the revenues generated by and/or attributable to residential properties. The difference in cost is subsidized by the commercial and open land type properties.

CONCLUSIONS

The intent of this report is to help local government officials in the Town of Amherst to better evaluate future land use choices by taking into account the cost of servicing versus revenues generated by the various types of development. As shown in the Results section of this report, the cost of servicing residential properties is subsidized by commercial and open land type properties.

Information obtained from the United States Census Bureau and Economics Research Associates shows that although the population base of Amherst has moderately increased over the past 10 years, employment within the Town has risen from 38,800 to 75,600. According to the Town of Amherst Bicentennial Comprehensive Plan, Amherst has accounted for 75% of job growth in the region. This further supports the results of this study, which show that the costs of providing services to residents is subsidized by commercial taxpayers.

This study also cites the following strengths as factors for continued growth:

- Strong white collar labor market
- Successful incentive programs
- Initiatives to help small businesses
- Desirable building stock
- Cultural and recreational opportunities

Communities striving to minimize the real property tax burden on residential taxpayers should consider the level of services and related costs that are provided to the different categories of land use. Therefore, a balance of various land uses is needed within the community to ensure the quality of services remains, while increases in real property taxes are kept to a minimum.

TOWN OF AMHERST INDUSTRIAL DEVELOPMENT AGENCY

COST OF SERVICING/REVENUES GENERATED LAND USE STUDY

November 2006

GOVERNMENT OFFICIALS INTERVIEWED AND/OR SURVEYED

Amherst Central School District	Mark Whyle
Amherst Sr. Fire Dispatcher	Ray Braun
Assessor	Harry Williams
Planning Director	Eric Gillert
Building Commissioner	Thomas Ketchum
Building Inspector	Rodderick Cameron
Chief of Police	John J. Moslow, Jr.
Director of Finance	Frank Belliotti
Disaster Coordinator	James Zymanek
Engineering Director	Jeff Burroughs
Receiver of Taxes/Town Clerk	Susan Jaros
Superintendent of Highways	Robert Anderson
Village of Williamsville Clerk/Treasurer	Sally Kuzon

Real Property Taxes	<u>Total</u>	Residential	<u>%</u>	Commercial	<u>%</u>	Open Land	<u>%</u>
Town of Amherst							
General	23,808,674	18,118,401	76.10	5,425,997	22.79	264,276	1.11
Part Town	2,274,040	1,730,544	76.10	518,254	22.79	25,242	1.11
Highway	8,581,861	6,530,796	76.10	1,955,806	22.79	95,259	1.11
Fire Protection	4,866,762	3,703,606	76.10	1,109,135	22.79	54,021	1.11
Sewer	17,551,735	13,356,870	76.10	4,000,040	22.79	194,824	1.11
Drainage	4,887,052	3,719,047	76.10	1,113,759	22.79	54,246	1.11
Water	732,406	557,361	76.10	166,915	22.79	8,130	1.11
Lighting	3,297,774	2,509,606	76.10	751,563	22.79	36,605	1.11
Community Environment	6,717,822	6,717,822	100.00	-	0.00	-	0.00
Amherst CSD	24,815,049	22,135,024	89.20	2,608,062	10.51	71,964	0.29
Sweet Home CSD	25,217,782	13,004,810	51.57	11,925,489	47.29	287,483	1.14
Williamsville CSD	84,774,978	69,049,220	81.45	14,632,161	17.26	1,093,597	1.29
County of Erie	38,998,995	35,372,088	90.70	3,392,913	8.70	233,994	0.60
Village of Williamsville	1,134,552	813,360	71.69	307,691	27.12	13,501	1.19
Total	247,659,482	197,318,556		47,907,784		2,433,142	
	,, -	- ,,		,,-		, ,	
Real Property Tax Items							
Town of Amherst							
General							
Other	125,000	95,125	76.10	28,488	22.79	1,388	1.11
PILOT	1,500,000	-	0.00	1,500,000	100.00	-	0.00
Interest and Penalties	260,000	192,660	74.10	62,660	24.10	4,680	1.80
Amherst CSD	383,465	342,051	89.20	40,302	10.51	1,112	0.29
Sweet Home CSD	1,450,100	747,817	51.57	685,752	47.29	16,531	1.14
Williamsville CSD	2,565,200	2,089,355	81.45	442,754	17.26	33,091	1.29
Total	6,283,765	3,467,008		2,759,955		56,802	
Non-Property Taxes							
Town of Amherst							
General							
Sales Tax	12,451,186	9,475,353	76.10	2,837,625	22.79	138,208	1.11
Franchise	1,200,000	1,200,000	100.00	2,037,023	0.00	130,200	0.00
Amherst CSD	2,530,000	2,256,760	89.20	265,903	10.51	7,337	0.29
Sweet Home CSD	2,495,025	1,286,684	51.57	1,179,897	47.29	28,443	1.14
Williamsville CSD	6,556,000	5,339,862	81.45	1,131,566	17.26	84,572	1.29
Total	25,232,211	19,558,659	01.40	5,414,991	17.20	258,561	1.20
1 oldi	20,202,211	10,000,000		0,414,001		200,001	
Departmental Income							
Town of Amherst							
General							
Clerk Fees	180,000	136,980	76.10	41,022	22.79	1,998	1.11
Conservation Fees	1,200	913	76.10	273	22.79	13	1.11
Senior Citizen Fees	99,320	99,320	100.00	-	0.00	-	0.00
Golf Charges	920,000	920,000	100.00	-	0.00	-	0.00
Recreation ID card	100,000	100,000	100.00	-	0.00	-	0.00
Rentals	55,000	55,000	100.00	-	0.00	-	0.00
Contributions for Youth	548,966	548,966	100.00	-	0.00	-	0.00
Miscellaneous Rec Fees	130,000	130,000	100.00	-	0.00	-	0.00
Lost Bid Deposits	3,000	3,000	100.00	-	0.00	-	0.00
Meals on Wheels	96,723	96,723	100.00	-	0.00	-	0.00
Central Alarm Revenues	301,027	301,027	100.00	-	0.00	-	0.00
Commissions	1,200	1,200	100.00	-	0.00	-	0.00
	, -						

	<u>Total</u>	<u>Residential</u>	<u>%</u>	<u>Commercial</u>	<u>%</u>	Open Land	<u>%</u>
Part Town							
Fire Prevention	3,900	2,968	76.10	889	22.79	43	1.11
Zoning Fees	175,400	92,962	53.00	82,438	47.00	-	0.00
Community Environment	040 740	404 005	70.40	40,400	00 70	0.004	
Solid Waste Village	212,740 2,828,476	<u>161,895</u> 2,650,954	76.10	48,483	22.79	<u>2,361</u> 4,416	1.11
Iotai	2,020,470	2,030,934		173,100		4,410	
Charges for Services							
Town of Amherst							
Highway	220,000	167,420	76.10	50,138	22.79	2,442	1.11
Sewer	2,221,500	1,690,562	76.10	506,280	22.79	24,659	1.11
Drainage	60,500	46,041	76.10	13,788	22.79	672	1.11
Amherst CSD	840,000	749,280	89.20	88,284	10.51	2,436	0.29
Sweet Home CSD	527,154	271,853	51.57	249,291	47.29	6,010	1.14
Williamsville CSD	421,520	343,328	81.45	72,754	17.26	5,438	1.29
Total	4,290,674	3,268,483		980,535		41,655	
Line of Monov							
Use of Money							
Town of Amherst General							
Interest and Earnings	511,400	389,175	76.10	116,548	22.79	5,677	1.11
Rentals	70,000	53,270	76.10	15,953	22.79	5,677	1.11
Rental Revenue	27,000	19,656	72.80	6,723	24.90	621	2.30
Part Town	68,950	52,471	76.10	15,714	22.79	765	1.11
Community Environment	137,900	104,942	76.10	31,427	22.79	1,531	1.11
Highway	160,880	122,430	76.10	36,665	22.79	1,786	1.11
Fire Protection	44,968	34,221	76.10	10,248	22.79	499	1.11
Sewer	339,030	258,002	76.10	77,265	22.79	3,763	1.11
Drainage	190,690	145,115	76.10	43,458	22.79	2,117	1.11
Water	23,000	17,503	76.10	5,242	22.79	255	1.11
Lighting	63,200	48,095	76.10	14,403	22.79	702	1.11
Amherst CSD	420,000	374,640	89.20	44,142	10.51	1,218	0.29
Sweet Home CSD	665,340	343,116	51.57	314,639	47.29	7,585	1.14
Williamsville CSD Total	<u>927,520</u> 3,649,878	755,465 2,718,101	81.45	<u>160,090</u> 892,517	17.26	<u>11,965</u> 39,260	1.29
Iotai	3,049,070	2,710,101		092,517		39,200	
Licenses and Permits							
Town of Amherst							
General Bingo Licenses	2,500	2,500	100.00	_	0.00	_	0.00
Dog Fines and Other Uses	2,500	2,500	100.00	_	0.00	-	0.00
Part Town	2,000	2,000	100.00		0.00		0.00
Building Permits	1,166,145	361,505	31.00	804,640	69.00	-	0.00
Electrical Permits	270,500	140,660	52.00	129,840	48.00	-	0.00
Plumbing Permits	368,600	184,300	50.00	184,300	50.00	-	0.00
Community Environment							
Debris Permits	90,000	36,000	40.00	54,000	60.00	-	0.00
Total	1,900,245	727,465		1,172,780		-	
Sale of Property							
Town of Amherst	FF 000	44.055	70.40	40 505	00 70	C11	
Community Environment	55,000 50,000	41,855	76.10	12,535 11 305	22.79	611 555	1.11
Highway Sewer	50,000 16,000	38,050 12,176	76.10 76.10	11,395 3,646	22.79 22.79	555 178	1.11 1.11
Amherst CSD	3,000	2,676	89.20	3,646 315	10.51	9	0.29
Sweet Home CSD	5,000 -	2,070	51.57	-	47.29	- -	1.14
Williamsville CSD	3,080	2,509	81.45	532	17.26	40	1.29
Total	127,080	97,266		28,423		1,392	-
		•		•			

-	<u>Total</u>	Residential	<u>%</u>	Commercial	<u>%</u>	Open Land	<u>%</u>
Fines and Forfeitures							
Town of Amherst							
General	1 000 000	4 200 000	70.40	440.000	00.70	40.000	
Fines, Forfeitures,Bail DWI Fines	1,800,000	1,369,800	76.10	410,220	22.79	19,980	1.11
Auction Revenue	95,000	72,295	76.10 76.10	21,651	22.79 22.79	1,055	1.11
Total	1,000	<u>761</u> 1,442,856	76.10	<u>228</u> 432.098	22.79	<u>11</u> 21.046	1.11
IUlai	1,090,000	1,442,050		432,090		21,040	<u> </u>
Miscellaneous							
Town of Amherst							
General							
Other Revenue	230,000	175,030	76.10	52,417	22.79	2,553	1.11
Interfund Reimbursements	28,000	21,308	76.10	6,381	22.79	311	1.11
Community Environment							
Other Revenue	280,000	213,080	76.10	63,812	22.79	3,108	1.11
Highway	60,000	45,660	76.10	13,674	22.79	666	1.11
Amherst CSD	65,000	57,980	89.20	6,832	10.51	189	0.29
Sweet Home CSD	298,550	153,962	51.57	141,184	47.29	3,403	1.14
Williamsville CSD	341,440	278,103	81.45	58,933	17.26	4,405	1.29
Total	1,302,990	945,123		343,233		14,634	
State Aid							
Town of Amherst							
General							
Per Capita	566,342	430,986	76.10	129,069	22.79	6,286	1.11
Mortgage tax	2,634,757	2,371,281	90.00	263,476	10.00	-,	0.00
State-Aid Grants	119,808	119,808	100.00		0.00	-	0.00
Property Revaluation	210,000	159,810	76.10	47,859	22.79	2,331	1.11
Highway	319,000	242,759	76.10	72,700	22.79	3,541	1.11
Community Environment	17,000	12,937	76.10	3,874	22.79	189	1.11
Amherst CSD	8,820,049	7,867,484	89.20	926,987	10.51	25,578	0.29
Sweet Home CSD	16,016,331	8,259,622	51.57	7,574,123	47.29	182,586	1.14
Williamsville CSD	24,050,400	19,589,051	81.45	4,151,099	17.26	310,250	1.29
Total	52,753,687	39,053,738		13,169,188		530,761	
Federal Aid							
Town of Amherst							
Federal Aid- Nutrition	260,000	197,860	76.10	59,254	22.79	2,886	1.11
Amherst CSD	307,000	273,844	89.20	32,266	10.51	890	0.29
Sweet Home CSD	-	-	51.57	-	47.29	-	1.14
Williamsville CSD	176,000	143,352	81.45	30,378	17.26	2,270	1.29
Total	743,000	615,056		121,897		6,047	

	Total	Residential	<u>%</u>	Commercial	<u>%</u>	Open Land	<u>%</u>
Other Sources							
Town of Amherst							
General							
Operating Transfers In	2,600,000	1,978,600	76.10	592,540	22.79	28,860	1.11
Unexpended Balance	191,000	145,351	76.10	43,529	22.79	2,120	1.11
Part Town							
Unexpended Balance	50,000	38,050	76.10	11,395	22.79	555	1.11
Community Environment							
Unexpended Balance	100,000	76,100	76.10	22,790	22.79	1,110	1.11
Highway							
Refund of Expenses	500,000	380,500	76.10	113,950	22.79	5,550	1.11
Unexpended Balance	120,000	91,320	76.10	27,348	22.79	1,332	1.11
Fire							
Unexpended Balance	68,000	51,748	76.10	15,497	22.79	755	1.11
Sewer							
Unexpended Balance	275,000	209,275	76.10	62,673	22.79	3,053	1.11
Drainage							
Unexpended Balance	104,000	79,144	76.10	23,702	22.79	1,154	1.11
Lighting							
Unexpended Balance	13,000	9,893	76.10	2,963	22.79	144	1.11
Amherst CSD	598,000	533,416	89.20	62,850	10.51	1,734	0.29
Sweet Home CSD	1,940,575	1,000,755	51.57	917,698	47.29	22,123	1.14
Williamsville CSD	2,596,000	2,114,442	81.45	448,070	17.26	33,488	1.29
County of Erie	213,253,952	193,421,334	90.70	18,553,094	8.70	1,279,524	0.60
Village of Williamsville	1,565,032	1,121,971	71.69	424,437	27.12	18,624	1.19
Total	223,974,559	201,251,899		21,322,534		1,400,126	
Total Revenues	572,642,047	473,115,164		94,719,042		4,807,841	
101011/07011003	512,042,041	-13,113,104		J7,713,042		-,00 <i>1</i> ,0 4 1	

TOWN OF AMHERST INDUSTRIAL DEVELOPMENT AGENCY COST OF SERVICING/REVENUES GENERATED LAND USE STUDY

Appendix C

	<u>Total</u>	Residential	<u>%</u>	<u>Commercial</u>	<u>%</u>	Open Land	<u>%</u>
General Support							
Town of Amherst							
General							
Town Board	245,931	187,153	76.10	56,048	22.79	2,730	1.11
Justices	1,087,287	827,425	76.10	247,793	22.79	12,069	1.11
Supervisor	193,952	147,597	76.10	44,202	22.79	2,153	1.11
Comptroller	477,257	363,193	76.10	108,767	22.79	5,298	1.11
Auditor	88,715	67,512	76.10	20,218	22.79	985	1.11
Purchasing	83,767	63,747	76.10	19,090	22.79	930	1.11
Assessor	914,042	767,795	84.00	137,106	15.00	9,140	1.00
Town Clerk	514,065	436,955	85.00	51,407	10.00	25,703	5.00
Law	211,798	161,178	76.10	48,269	22.79	2,351	1.11
Personnel	251,924	191,714	76.10	57,413	22.79	2,796	1.11
Engineering	672,358	268,943	40.00	302,561	45.00	100,854	15.00
Elections	152,200	152,200	100.00	-	0.00	-	0.00
Buildings	1,031,447	784,931	76.10	235,067	22.79	11,449	1.11
Libraries	156,728	156,728	100.00	-	0.00	-	0.00
Central Data Process	150,000	114,150	76.10	34,185	22.79	1,665	1.11
Harlem Road School	46,608	46,608	100.00	-	0.00	-	0.00
Central Computer Service	298,373	227,062	76.10	67,999	22.79	3,312	1.11
Taxes on Town Property	170,000	129,370	76.10	38,743	22.79	1,887	1.11
Telephone	209,150	159,163	76.10	47,665	22.79	2,322	1.11
Erroneous Taxes	41,109	31,284	76.10	9,369	22.79	456	1.11
Contingent	1,239,158	942,999	76.10	282,404	22.79	13,755	1.11
Unallocated Insurance	15,000	11,415	76.10	3,419	22.79	167	1.11
Association Dues	3,000	2,283	76.10	684	22.79	33	1.11
Part Town	198,000	150,678	76.10	45,124	22.79	2,198	1.11
Community Environment	79,108	60,201	76.10	18,029	22.79	878	1.11
Highway	132,505	100,836	76.10	30,198	22.79	1,471	1.11
Water	7,000	5,327	76.10	1,595	22.79	78	1.11
Total	8,670,482	6,558,450		1,907,354		204,678	
Public Safety							
Town of Amherst							
General							
Central Alarm	859,386	625,633	72.80	213,987	24.90	19,766	2.30
Crossing Guards	170,000	129,370	76.10	38,743	22.79	1,887	1.11
Police Patrolman	11,714,704	7,028,822	60.00	4,451,588	38.00	234,294	2.00
Police Office	2,758,512	1,655,107	60.00	1,048,235	38.00	234,234 55,170	2.00
Traffic Control	576,009	438,343	76.10	131,272	22.79	6,394	1.11
Animal Control	126,118	126,118	100.00	101,272	0.00	0,004	0.00
Traffic and Safety Civil Def.	1,000	761	76.10	228	22.79	11	1.11
Disaster Coordinator	168,355	92,595	55.00	75,760	45.00	-	0.00
Part Town	100,555	92,595	55.00	75,700	45.00	-	0.00
Building Department	1,923,089	1,038,468	54.00	884,621	46.00		0.00
Community Environment	299,409		76.10	68,235	22.79	2 2 2 2 2	1.11
Fire Districts	4,893,601	227,850	67.00		32.00	3,323	1.11
Total	23,490,183	3,278,713	67.00	1,565,952	32.00	48,936	1.00
	23,490,103	14,641,781		8,478,621		369,781	<u> </u>
Health							
Town of Amherst							
Part Town							
Registrar of Vital Statistics	2 569	2 569	100.00		0.00		0.00
Total	2,568 2,568	2,568	100.00	-	0.00	-	0.00
	2,300	2,568		-		-	

Appendix C

Transportation		Total	Residential	<u>%</u>	Commercial	<u>%</u>	Open Land	<u>%</u>
General Fils/bask Superintendent 551.598 518.502 94.00 27.580 5.00 5.075 1.00 Highway Garage 907.502 853.052 94.00 15.750 5.00 3.150 1.00 Highway Uspring 1.787.673 1.689.813 94.00 15.750 5.00 1.355 1.00 Machinery 1.435.915 1.349.760 94.00 71.786 5.00 12.858 1.00 Snow Removal 2.561.782 2.408.084 94.00 12.8090 5.00 2.268 1.00 Outsid 228.761 272.375 94.00 1.489 5.00 2.268 1.00 Custodian 276.107 259.541 94.00 13.805 5.00 2.761 1.00 Total 9.1503 177.750 100.00 0.00 0.00 2.000 2.000 2.000 2.000 0.00 0.00 1.000 1.000 1.000 1.000 1.000 1.000 1.000 1.000 1.000 1.000<	Transportation							_
Highway Superintendent 551.598 518.802 94.00 27.580 5.00 5.10 1.00 Highway Liphting 315.000 226,100 94.00 15,750 5.00 3.150 1.00 Highway Liphting 315.000 226,100 94.00 15,750 5.00 1.435 1.00 Machinery 1.435.915 1.348,760 94.00 17.766 5.00 12.651 1.00 Machinery 1.435.915 1.248,540 94.00 17.266 5.00 16.150 1.00 Improvements 1.015,000 954,100 94.00 13.805 5.00 2.681 1.00 Custodian 2.761,07 225,941 94.00 13.805 5.00 2.761 1.00 Senior Outreach 86.845 86.844 100.00 - 0.00 - 0.00 Nuttion Program 177,750 177,750 100.00 - 0.00 - 0.00 Senior Outreach 86.844 86.844 100.00	Town of Amherst							
Highway Garage 907.502 653.052 94.00 45.375 5.00 9.075 1.00 Highway Upining 315.000 228,100 94.00 15.750 5.00 3.150 1.00 Machinery 1.435.9115 1.489.413 94.00 71.796 5.00 12.359 1.00 Snow Removal 2.561.792 2.408.04 94.00 51.200 25.618 1.00 Bush and Weed Removal 2.276.17 229.271 457.57 91.00 1.015.00 28.91.00 1.488 5.00 2.288 1.00 Custodian 2.2761 272.375 94.00 1.305 5.00 2.781 1.00 Total 9.150.348 8.601.327 457.517 91.503 1.00 0.00 - 0.00 Nutrition Program 177.750 100.00 - 0.00 - 0.00 Total 1.984.782 1.894.782 - - - - Culture and Recreation Toroy of Anherst 6.613.4								
Highway Lighting 315.000 286,100 94.00 15,750 5.00 3.160 1.00 General Repairs 1,797,673 1,689,813 94.00 71,796 5.00 143,569 1.00 Machinary 1,435,915 1,349,760 94.00 71,796 5.00 143,569 1.00 Improvements 1,015,000 954,100 94.00 128,090 5.00 2,888 1.00 Custodian 2,751,07 236,941 94.00 13,805 5.00 2,781 1.00 Total 9,150,348 8,601,327 457,517 91,503 1.00 7.00 - 0.00 - 0.00 Senior Outreach 88,644 86,445 100.00 - 0.00 - 0.00 General 7.7750 177,750 100.00 - 0.00 - 0.00 Total 1,847,782 1,984,782 - - - - - - - - - - <t< td=""><td></td><td></td><td>,</td><td></td><td></td><td></td><td>- /</td><td></td></t<>			,				- /	
Highway Chart <							,	
General Repairs 1.797.673 1.689.813 94.00 89.884 5.00 17.976 5.00 14.359.915 1.349.760 94.00 17.976 5.00 14.359.915 1.00 Snow Removal 2.5617.92 2.40.084 94.00 128.090 5.00 2.5618 1.00 Dush and Weed Removal 289.761 272.375 94.00 14.489 5.00 2.2898 1.00 Custodian 2.761.10 259.541 94.00 13.805 5.00 2.2898 1.00 Castodian 9.150.348 8.601.327 457.517 91.503 1.005 Senior Outreach 86.845 86.845 100.00 - 0.00 - 0.00 Senior Outreach 86.847.86 1.984.782 - - - - - Town of Amherst General 942.731 942.731 100.00 - 0.00 - 0.00 Gold Course Maint-Par3 510.526 510.526 100.00 - 0.00 -		315,000	296,100	94.00	15,750	5.00	3,150	1.00
Machinery 1.435,915 1.349,760 94.00 71.796 5.00 1.4359 1.00 Snow Removal 2.561.792 2.400.084 94.00 50.750 5.00 128.090 5.00 22.618 1.00 Custodian 289,761 272.375 94.00 14.488 5.00 2.788 1.00 Custodian 9.150.348 8.601.327 457.517 91.503 1 Economic Assistance Town of Amherst Programs for the Elderly 1.659.053 10.00 - 0.00 - 0.00 Nutrition Program 177.750 177.750 100.00 - 0.00 - 0.00 Total 1.984.782 - - - - - - Culture and Recreation 161.544 61.134 100.00 - 0.00 - 0.00 Total 1.984.782 - - - - - - - - - - - - - <t< td=""><td>0,</td><td>1 707 673</td><td>1 690 913</td><td>04.00</td><td>80 884</td><td>5.00</td><td>17 077</td><td>1 00</td></t<>	0,	1 707 673	1 690 913	04.00	80 884	5.00	17 077	1 00
Snow Reinoval Improvements 256.1782 2.408.084 94.00 128.090 5.00 5.00 10.15 Bush and Weed Removal Custodian 289.761 272.375 94.00 14.488 5.00 2.898 1.00 Custodian 276,107 259.541 94.00 13.805 5.00 2.781 1.00 Total 9,150.348 8.601.327 457.517 91.503 1.00 Programs for the Elderly 1.659.053 1.659.053 100.00 0.00 0.00 0.00 Senior Outreach 68.845 86.445 100.00 0.00 0.00 0.00 Town of Amherst - - - - - - Culture and Recreation 1.984,782 - - - - - Cown of Amherst - 1.984,782 1.942,731 100.00 0.00 - 0.00 General - - - - - - - - - <	•				-			
Improvements 1.015.000 264.100 94.00 50.750 5.00 2.08 1.00 Custodian 289.761 272.375 94.00 13.805 5.00 2.88 1.00 Total 9.150.348 8.601.327 457.517 91.503 91.503 Economic Assistance Town of Amherst 91.503 1.000 - 0.00 - 0.00 Nutrition Program 177.750 177.750 100.00 - 0.00 - 0.00 Meels on Wheels 61.134 61.134 100.00 - 0.00 - 0.00 Total 1.984.782 1.947.782 - - - - Culture and Recreation 61.134 100.00 - 0.00 - 0.00 General - - - - - - - Old Curse Maint-Cakwo 216.460 19.640 100.00 - 0.00 - 0.00 General - -<	3							
Bush and Weed Removal Custodian 289,761 272,375 94.00 14,488 5.00 2,898 1.00 Total 9,150,348 8,601,327 457,517 91,503 Economic Assistance Troyn of Amherst Programs for the Elderly Senior Outreach 1,659,053 1,659,053 100.00 0.00 0.00 0.00 Senior Outreach 86,845 180.00 0.00 0.00 0.00 Senior Outreach 86,845 180.00 0.00 0.00 0.00 Total 1,984,782 1,984,782 - - - Cutture and Recreation 1,984,782 1,984,782 - - - Contrast 1984,782 1,984,782 - - - - Cuture and Recreation 0.00 0.00 0.00 0.00 0.00 0.00 - 0.00 - 0.00 - 0.00 - 0.00 - 0.00 - 0.00 - 0.00 - 0.00 - 0.00 -					-		,	
Custodian Total 276,107 259,541 94.00 13,805 5.00 2,761 1.00 Total 9,150,348 8,601,327 457,517 91,503 Economic Assistance Town of Amherst Programs for the Elderly 1,659,053 100.00 0.00 0.00 Nutrition Program 177,750 177,750 177,750 100.00 0.00 0.00 Total 61,134 61,134 100.00 0.00 0.00 0.00 Total 1,994,782 1,984,782 - - - - Culture and Recreation Town of Amherst General - - - - Qien Park 180,00 10,000 - 0.00 - 0.00 - 0.00 Goir Course MaintPar3 510,526 510,526 100.00 - 0.00 - 0.00 Goir Course MaintOakwoc 216,460 126,450 100.00 - 0.00 - 0.00 Goir Course MaintOakwoc 216,460	•				-			
Total 9,150,348 8,601,327 457,517 91,503 Economic Assistance Town of Amherst Programs for the Elderly 1,659,053 100.00 0.00 0.00 0.00 Nutrition Program 177,750 177,750 100.00 0.00 0.00 0.00 Senior Outreach 86,845 86,845 100.00 0.00 0.00 Total 1,984,782 1,984,782 - - - Culture and Recreation Town of Amherst General - - - Parks 942,731 942,731 100.00 - 0.00 - 0.00 General - - - - - - - Own of Amherst 16,800 18,000 100.00 - 0.00 - 0.00 - 0.00 General - 289,534 289,534 100.00 - 0.00 - 0.00 Clearifiel 040,5284 040,5284 100.00 <								
Town of Amherst Programs for the Elderly 1,659,053 1,059,053 100.00 - 0.00 - 0.00 Senior Outreach 88,845 86,845 100.00 - 0.00 - 0.00 Meals on Wheels 61,134 100.00 - 0.00 - 0.00 Total 1,984,782 1,984,782 - - - Culture and Recreation Town of Amherst General - - - - General 1942,731 942,731 100.00 - 0.00 - 0.00 Golf Course MaintPar3 510,526 510,526 100.00 - 0.00 - 0.00 Golf Course MaintOakwoc 216,460 216,460 100.00 - 0.00 - 0.00 Golf Course MaintDakwoc 216,460 100.00 - 0.00 - 0.00 Golf Course MaintDakwoc 216,460 194,100.00 - 0.00 - 0.00 <t< td=""><td>Total</td><td>9,150,348</td><td>8,601,327</td><td></td><td>457,517</td><td></td><td>91,503</td><td></td></t<>	Total	9,150,348	8,601,327		457,517		91,503	
Town of Amherst Programs for the Elderly 1,659,053 1,059,053 100.00 - 0.00 - 0.00 Senior Outreach 88,845 86,845 100.00 - 0.00 - 0.00 Meals on Wheels 61,134 100.00 - 0.00 - 0.00 Total 1,984,782 1,984,782 - - - Culture and Recreation Town of Amherst General - - - - General 1942,731 942,731 100.00 - 0.00 - 0.00 Golf Course MaintPar3 510,526 510,526 100.00 - 0.00 - 0.00 Golf Course MaintOakwoc 216,460 216,460 100.00 - 0.00 - 0.00 Golf Course MaintDakwoc 216,460 100.00 - 0.00 - 0.00 Golf Course MaintDakwoc 216,460 194,100.00 - 0.00 - 0.00 <t< td=""><td></td><td></td><td></td><td></td><td></td><td></td><td></td><td></td></t<>								
Programs for the Elderly Nutrition Program 1,659,053 100.00 - 0.00 - 0.00 Senior Outreach 86,845 86,845 100.00 - 0.00 - 0.00 Total 1,984,782 1984,782 - - - - Cutture and Recreation 1,984,782 1984,782 - - - - Cons of Amherst General - - - - - - 0.00 <td></td> <td></td> <td></td> <td></td> <td></td> <td></td> <td></td> <td></td>								
Nutrition Program 177,750 177,750 100.00 - 0.00 - 0.00 Meals on Wheels 61,134 61,134 100.00 - 0.00 - 0.00 Total 1,984,782 1,984,782 - - - - Culture and Recreation -		4 050 050	4 050 050	100.00		0.00		0.00
Senior Outreach Meals on Wheels 66,845 66,845 100.00 - 0.00 - 0.00 Total 1,984,782 - - - - - Culture and Recreation Town of Amherst General - - - - - Parks 942,731 942,731 100.00 - 0.00 - 0.00 Golf Course MaintPar3 510,526 510,526 100.00 - 0.00 - 0.00 Golf Course MaintOakwoc 216,460 216,460 100.00 - 0.00 - 0.00 Clearfield 405,528 400.528 400.00 - 0.00 - 0.00 Recreation Joint Proj. 1,301,404 130,1040 100.00 - 0.00 - 0.00 Neth Forest Park 73,566 73,566 100.00 - 0.00 - 0.00 Oakwood Golf 67,325 67,325 100.00 - 0.00 - 0.00	o ,				-		-	
Meals on Wheels Total 61,134 61,134 100.00 - 0.00 - 0.00 Total 1,984,782 1,984,782 - - - - Culture and Recreation Town of Amherst General 942,731 942,731 100.00 - 0.00 - 0.00 Gen Park 18,000 18,000 100.00 - 0.00 - 0.00 Gent Course Maint-Par3 510,526 510,526 100.00 - 0.00 - 0.00 Golf Course Maint-Par3 510,528 405,528 100.00 - 0.00 - 0.00 Mainst Recreation Co. 289,534 209,534 100.00 - 0.00 - 0.00 Bassett Park 72,825 72,825 100.00 - 0.00 - 0.00 North Amherst Comm. 209,194 209,194 100.00 - 0.00 - 0.00 Adubton Golf 73,566 73,256 100.00 - 0.00 <td< td=""><td>5</td><td></td><td></td><td></td><td></td><td></td><td></td><td></td></td<>	5							
Total 1,984,782 1,984,782 - - Culture and Recreation Town of Amherst General - - - Parks 942,731 942,731 100.00 - 0.00 - 0.00 Glen Park 18,000 18,000 100.00 - 0.00 - 0.00 Glo Course Maint-Par3 510,526 100.00 - 0.00 -								
Culture and Recreation Town of Amherst General Sector Parks 942,731 100.00 - 0.00 - 0.00 Glen Park 18,000 18,000 100.00 - 0.00 - 0.00 Golf Course Maint-Par3 510,526 510,526 100.00 - 0.00 - 0.00 Golf Course Maint-Oakwoc 216,460 216,460 0.00 - 0.00 - 0.00 Bassett Park 72,825 72,825 100.00 - 0.00 - 0.00 North Amherst Comm. 209,194 209,194 100.00 - 0.00 - 0.00 North Forest Park 73,566 73,566 00.00 - 0.00 - 0.00 Adubon Golf 236,507 236,507 100.00 - 0.00 - 0.00 Vouth Program 685,411 685,411 100.00 - 0.00 - 0.00 Youth Program 682,411 668,74 6	······································			100.00		0.00	-	0.00
Town of Amherst General Parks 942,731 942,731 100.00 - 0.00 - 0.00 Glen Park 18,000 18,000 100.00 - 0.00 - 0.00 Golf Course Maint-Par3 510,526 510,526 100.00 - 0.00 - 0.00 Golf Course Maint-Oakwoc 289,534 289,534 100.00 - 0.00 - 0.00 Amherst Recreation Co. 289,534 289,528 100.00 - 0.00 - 0.00 Bassett Park 72,825 72,825 100.00 - 0.00 - 0.00 North Amherst Comm. 209,194 209,194 100.00 - 0.00 - 0.00 North Forest Park 73,566 73,556 100.00 - 0.00 - 0.00 Adubuon Golf 236,507 236,507 100.00 - 0.00 - 0.00 Vauth Program 685,411 685,411		1,904,702	1,904,702					
General Parks 942,731 942,731 100.00 - 0.00 - 0.00 Glen Park 18,000 18,000 100.00 - 0.00 - 0.00 Golf Course Maint-Par3 510,526 510,526 100.00 - 0.00 - 0.00 Golf Course Maint-Oakwoc 216,460 216,460 100.00 - 0.00 - 0.00 Amherst Recreation Co. 289,534 289,534 100.00 - 0.00 - 0.00 North Amherst Corm. 209,194 209,194 100.00 - 0.00 - 0.00 North Amherst Corm. 209,194 209,194 100.00 - 0.00 - 0.00 North Forest Park 73,566 73,566 100.00 - 0.00 - 0.00 Audubon Golf 67,325 67,325 100.00 - 0.00 - 0.00 Youth Program 685,411 685,411 100.00 -								
Parks 942,731 942,731 100.00 - 0.00 - 0.00 Glen Park 18,000 18,000 100.00 - 0.00 - 0.00 Golf Course Maint-Par3 510,526 510,526 100.00 - 0.00 - 0.00 Amherst Recreation Co. 289,534 289,534 100.00 - 0.00 - 0.00 Bassett Park 72,825 72,825 100.00 - 0.00 - 0.00 North Amherst Comm. 209,194 209,194 100.00 - 0.00 - 0.00 North Forest Park 73,566 73,566 100.00 - 0.00 - 0.00 Audubon Golf 236,507 236,507 100.00 - 0.00 - 0.00 Par 3 Golf 35,031 35,031 100.00 - 0.00 - 0.00 Youth Program 685,411 685,411 100.00 - 0.00 - 0								
Glen Park 18,000 18,000 100.00 - 0.00 - 0.00 Golf Course MaintOakwoc 216,460 100.00 - 0.00 - 0.00 Amherst Recreation Co. 289,534 289,534 100.00 - 0.00 - 0.00 Bassett Park 72,825 72,825 100.00 - 0.00 - 0.00 North Amherst Comm. 209,194 209,194 100.00 - 0.00 - 0.00 North Amherst Comm. 209,194 209,194 100.00 - 0.00 - 0.00 North Forest Park 73,566 73,566 100.00 - 0.00 - 0.00 Audubon Golf 236,507 236,507 100.00 - 0.00 - 0.00 Par3 Golf 35,031 35,031 100.00 - 0.00 - 0.00 Youth Center 785,075 785,075 100.00 - 0.00 - 0.00		040 704	040 704	100.00		0.00		0.00
Golf Course MaintPar3 510,526 510,526 100.00 - 0.00 - 0.00 Golf Course MaintOakwoc 216,460 216,460 100.00 - 0.00 - 0.00 Amherst Recreation Co. 289,534 289,534 100.00 - 0.00 - 0.00 Bassett Park 72,825 72,825 100.00 - 0.00 - 0.00 North Amherst Comm. 209,194 209,194 100.00 - 0.00 - 0.00 Recreation Joint Proj. 1,301,040 1,301,040 100.00 - 0.00 - 0.00 Audubon Golf 236,507 236,507 100.00 - 0.00 - 0.00 Audubon Golf 67,325 67,325 100.00 - 0.00 - 0.00 Vauth Program 685,411 685,411 100.00 - 0.00 - 0.00 Vauth Program 676,874 676,874 100.00 - 0.								
Golf Course MaintOakwoc 216,460 216,460 100.00 - 0.00 - 0.00 Amherst Recreation Co. 289,534 289,534 100.00 - 0.00 - 0.00 Clearfield 405,528 405,528 100.00 - 0.00 - 0.00 Bassett Park 72,825 72,825 100.00 - 0.00 - 0.00 North Amherst Comm. 209,194 209,194 100.00 - 0.00 - 0.00 North Forest Park 73,566 73,566 73,566 0.00 - 0.00 - 0.00 Audubon Golf 236,507 236,507 100.00 - 0.00 - 0.00 Youth Program 685,411 685,411 100.00 - 0.00 - 0.00 Youth Program 676,874 676,874 100.00 - 0.00 - 0.00 Museum 676,871 318,140 48.00 344,651 52.								
Amherst Recreation Co. 289,534 289,534 100.00 - 0.00 - 0.00 Clearfield 405,528 405,528 100.00 - 0.00 - 0.00 Bassett Park 72,825 72,825 100.00 - 0.00 - 0.00 North Amherst Comm. 209,194 209,194 100.00 - 0.00 - 0.00 North Forest Park 73,566 73,566 100.00 - 0.00 - 0.00 Audubon Golf 236,507 236,507 100.00 - 0.00 - 0.00 Audubon Golf 35,031 35,031 100.00 - 0.00 - 0.00 Youth Program 685,411 685,411 685,411 0.00 - 0.00 - 0.00 Youth Program 676,874 676,874 100.00 - 0.00 - 0.00 Museum 676,874 676,874 100.00 - 0.00								
Clearfield 405,528 405,528 100.00 - 0.00 - 0.00 Bassett Park 72,825 72,825 100.00 - 0.00 - 0.00 North Amherst Comm. 209,194 209,194 100.00 - 0.00 - 0.00 Recreation Joint Proj. 1,301,040 100.00 - 0.00 - 0.00 North Forest Park 73,566 73,566 100.00 - 0.00 - 0.00 Audubon Golf 67,325 67,325 100.00 - 0.00 - 0.00 Par 3 Golf 35,031 35,031 100.00 - 0.00 - 0.00 Youth Center 785,075 785,075 100.00 - 0.00 - 0.00 Celebrations 21,500 21,500 100.00 - 0.00 - 0.00 Town of Amherst - - 9.00 - 91.00 - 0.00 <t< td=""><td></td><td></td><td></td><td></td><td></td><td></td><td></td><td></td></t<>								
Bassett Park 72,825 72,825 100.00 - 0.00 - 0.00 North Amherst Comm. 209,194 209,194 100.00 - 0.00 - 0.00 Recreation Joint Proj. 1,301,040 1,301,040 100.00 - 0.00 - 0.00 North Forest Park 73,566 73,566 100.00 - 0.00 - 0.00 Audubon Golf 236,507 236,507 100.00 - 0.00 - 0.00 Par 3 Golf 67,325 67,325 100.00 - 0.00 - 0.00 Youth Program 685,411 685,411 100.00 - 0.00 - 0.00 Museum 676,874 676,874 100.00 - 0.00 - 0.00 Total 6,547,127 6,547,127 - - - - - Home and Community 7000 1,000 1,000 0.00 - 0.00 -								
North Amherst Comm. 209,194 209,194 100.00 - 0.00 - 0.00 Recreation Joint Proj. 1,301,040 1,301,040 100.00 - 0.00 - 0.00 North Forest Park 73,566 73,566 100.00 - 0.00 - 0.00 Audubon Golf 236,507 236,507 100.00 - 0.00 - 0.00 Oakwood Golf 67,325 67,325 100.00 - 0.00 - 0.00 Youth Program 685,411 685,411 100.00 - 0.00 - 0.00 Youth Program 685,411 685,411 100.00 - 0.00 - 0.00 Youth Center 785,075 786,075 100.00 - 0.00 - 0.00 Celebrations 21,500 21,500 100.00 - 0.00 - 0.00 Total - 9.00 - 91.00 - 0.00 -		-						
Recreation Joint Proj. 1,301,040 1,301,040 100.00 - 0.00 - 0.00 North Forest Park 73,566 73,566 100.00 - 0.00 - 0.00 Audubon Golf 236,507 236,507 100.00 - 0.00 - 0.00 Dakwood Golf 67,325 67,325 100.00 - 0.00 - 0.00 Par 3 Golf 35,031 35,031 100.00 - 0.00 - 0.00 Youth Program 685,411 685,411 100.00 - 0.00 - 0.00 Museum 676,874 676,874 100.00 - 0.00 - 0.00 Total 6,547,127 6,547,127 - - - - - 0.00 - 0.00 - 0.00 Part Town Zoning Board 662,791 318,140 48.00 344,651 52.00 - 0.00 Baning - -								
North Forest Park 73,566 73,566 100.00 0.00 0.00 0.00 Audubon Golf 236,507 236,507 100.00 0.00 0.00 0.00 Oakwood Golf 67,325 67,325 100.00 0.00 0.00 0.00 Par 3 Golf 35,031 35,031 100.00 0.00 0.00 0.00 Youth Program 685,411 685,411 100.00 0.00 0.00 0.00 Youth Center 785,075 785,075 100.00 0.00 0.00 0.00 Museum 676,874 676,874 100.00 0.00 0.00 0.00 Celebrations 21,500 21,500 100.00 0.00 0.00 0.00 Total 6.547,127 - - - - - 0.00 0.00 0.00 0.00 0.00 0.00 0.00 0.00 0.00 0.00 0.00 0.00 0.00 0.00 0.00 0.00 0.00 0.		-			-		_	
Audubon Golf 236,507 236,507 100.00 - 0.00 - 0.00 Oakwood Golf 67,325 67,325 100.00 - 0.00 - 0.00 Par 3 Golf 35,031 35,031 100.00 - 0.00 - 0.00 Youth Program 685,411 685,411 100.00 - 0.00 - 0.00 Youth Center 785,075 785,075 100.00 - 0.00 - 0.00 Museum 676,874 676,874 100.00 - 0.00 - 0.00 Total 6,547,127 6,547,127 - - - - Home and Community 662,791 318,140 48.00 344,651 52.00 - 0.00 Planning - 9.00 - 91.00 - 0.00 Shade Trees 648,943 648,943 100.00 - 0.00 - 0.00 Composting 479,112	,							
Oakwood Golf 67,325 67,325 100.00 - 0.00 - 0.00 Par 3 Golf 35,031 35,031 100.00 - 0.00 - 0.00 Youth Program 685,411 685,411 100.00 - 0.00 - 0.00 Youth Center 785,075 785,075 100.00 - 0.00 - 0.00 Museum 676,874 676,874 100.00 - 0.00 - 0.00 Total 6,547,127 6,547,127 - - - - - Home and Community 662,791 318,140 48.00 344,651 52.00 - 0.00 Planning - - 9.00 - 91.00 - 0.00 Highway Zoning Signs 1,000 1,000 100.00 - 0.00 - 0.00 Shade Trees 648,943 648,943 100.00 - 0.00 - 0.00					-		_	
Par 3 Golf 35,031 35,031 100.00 - 0.00 - 0.00 Youth Program 685,411 685,411 100.00 - 0.00 - 0.00 Youth Center 785,075 785,075 100.00 - 0.00 - 0.00 Museum 676,874 676,874 100.00 - 0.00 - 0.00 Celebrations 21,500 21,500 100.00 - 0.00 - 0.00 Total 6,547,127 6,547,127 - - - - - - 0.00 - 0.00 - 0.00 - 0.00 - 0.00 - 0.00 - 0.00 - - - - - - - - 0.00 - 0.00 - 0.00 - 0.00 - 0.00 - 0.00 - 0.00 - 0.00 - 0.00 - 0.00 -					-		_	
Youth Program Youth Center 685,411 685,411 100.00 - 0.00 - 0.00 Museum 676,874 676,874 100.00 - 0.00 - 0.00 Celebrations 21,500 21,500 100.00 - 0.00 - 0.00 Total 6,547,127 6,547,127 - - - - Home and Community Town of Amherst Part Town Zoning Board 662,791 318,140 48.00 344,651 52.00 - 0.00 Highway Zoning Signs 1,000 1,000 100.00 - 0.00 - 0.00 Shade Trees 648,943 648,943 100.00 - 0.00 - 0.00 Composting 479,112 364,604 76.10 1,114,501 22.79 54,282 1.11 Debris 1,134,776 863,565 76.10 258,615 22.79 5,318 1.11 Household Hazard Waste 34,000 25,874 76.10 7,749					-		-	
Museum Celebrations 676,874 21,500 676,874 21,500 100.00 100.00 - 0.00 - 0.00 Total 6,547,127 6,547,127 - - - - Home and Community Town of Amherst Part Town Zoning Board 662,791 318,140 48.00 344,651 52.00 - 0.00 Planning - 9.00 - 91.00 - 0.00 Highway Zoning Signs 1,000 1,000 100.00 - 0.00 - 0.00 Shade Trees 648,943 648,943 100.00 - 0.00 - 0.00 Composting 479,112 364,604 76.10 1,114,501 22.79 54,282 1.11 Debris 1,134,776 863,565 76.10 25,874 76.10 7,749 22.79 377 1.11 Household Hazard Waste 34,000 25,874 76.10 7,749 22.79 131,417 1.11 Drainage 2,539,918 1,932,878 76.10 </td <td></td> <td></td> <td></td> <td></td> <td>-</td> <td>0.00</td> <td>-</td> <td>0.00</td>					-	0.00	-	0.00
Celebrations 21,500 21,500 100.00 - 0.00 - 0.00 Total 6,547,127 6,547,127 - 0.00 - 0.00	Youth Center	785,075	785,075	100.00	-	0.00	-	0.00
Total 6,547,127 6,547,127 - - Home and Community Town of Amherst Part Town Zoning Board 662,791 318,140 48.00 344,651 52.00 - 0.00 Planning - 9.00 - 91.00 - 0.00 Highway Zoning Signs 1,000 1,000 100.00 - 0.00 - 0.00 Shade Trees 648,943 648,943 100.00 - 0.00 - 0.00 Community Environment Garbage 4,890,308 3,721,524 76.10 1,114,501 22.79 54,282 1.11 Debris 1,134,776 863,565 76.10 258,615 22.79 12,596 1.11 Household Hazard Waste 34,000 25,874 76.10 7,749 22.79 377 1.11 Drainage 2,539,918 1,932,878 76.10 578,847 22.79 28,193 1.11 Water 357,916 272,374 76.10 81,569 22.79 3,70,	Museum	676,874	676,874	100.00	-	0.00	-	0.00
Home and Community Town of Amherst Part Town Zoning Board 662,791 318,140 48.00 344,651 52.00 - 0.00 Planning - - 9.00 - 91.00 - 0.00 Highway Zoning Signs 1,000 1,000 100.00 - 0.00 - 0.00 Shade Trees 648,943 648,943 100.00 - 0.00 - 0.00 Community Environment - - 76.10 1,114,501 22.79 54,282 1.11 Composting 479,112 364,604 76.10 109,190 22.79 5,318 1.11 Debris 1,134,776 863,565 76.10 258,615 22.79 12,596 1.11 Household Hazard Waste 34,000 25,874 76.10 7,749 22.79 377 1.11 Sewer 11,839,353 9,009,748 76.10 578,847 22.79 28,193 1.11 Water 357,916 272,374 76.10 <	Celebrations	21,500		100.00	-	0.00	-	0.00
Town of Amherst Part Town Zoning Board 662,791 318,140 48.00 344,651 52.00 0.00 Planning 9.00 91.00 0.00 0.00 Highway Zoning Signs 1,000 1,000 100.00 0.00 0.00 Shade Trees 648,943 648,943 100.00 0.00 0.00 Community Environment 31721,524 76.10 1,114,501 22.79 54,282 1.11 Composting 479,112 364,604 76.10 109,190 22.79 5,318 1.11 Debris 1,134,776 863,565 76.10 258,615 22.79 12,596 1.11 Household Hazard Waste 34,000 25,874 76.10 7,749 22.79 377 1.11 Sewer 11,839,353 9,009,748 76.10 578,847 22.79 28,193 1.11 Drainage 2,539,918 1,932,878 76.10 578,847 22.79 28,193 1.11 Water 357,916 272,374 76.10 81,569 22.79	Total	6,547,127	6,547,127		-		-	
Town of Amherst Part Town - - - - - - - 0.00 - 0.00 - 0.00 - 0.00 - - 0.00 - 91.00 - 0.00 -	Home and Community							
Part Town Zoning Board 662,791 318,140 48.00 344,651 52.00 - 0.00 Planning - 9.00 - 91.00 - 0.00 Highway Zoning Signs 1,000 1,000 100.00 - 0.00 - 0.00 Shade Trees 648,943 648,943 100.00 - 0.00 - 0.00 Community Environment - - 76.10 1,114,501 22.79 54,282 1.11 Composting 479,112 364,604 76.10 109,190 22.79 5,318 1.11 Debris 1,134,776 863,565 76.10 258,615 22.79 12,596 1.11 Household Hazard Waste 34,000 25,874 76.10 7,749 22.79 377 1.11 Sewer 11,839,353 9,009,748 76.10 578,847 22.79 28,193 1.11 Drainage 2,539,918 1,932,878 76.10 578,847<	-							
Zoning Board662,791318,14048.00344,65152.00-0.00Planning9.00-91.00-0.00Highway Zoning Signs1,0001,000100.00-0.00-0.00Shade Trees648,943648,943100.00-0.00-0.00Community Environment0.00-0.00-0.00Composting479,112364,60476.101,114,50122.7954,2821.11Debris1,134,776863,56576.10258,61522.7912,5961.11Household Hazard Waste34,00025,87476.107,74922.793771.11Sewer11,839,3539,009,74876.10578,84722.7928,1931.11Drainage2,539,9181,932,87876.10578,84722.7928,1931.11Water357,916272,37476.1081,56922.793,70,351.11Lighting336,4962,539,07376.10760,38722.7937,0351.11								
Planing - 9.00 - 91.00 - 0.00 Highway Zoning Signs 1,000 1,000 100.00 - 0.00 0.00 Shade Trees 648,943 648,943 100.00 - 0.00 0.00 Community Environment - - 76.10 1,114,501 22.79 54,282 1.11 Composting 479,112 364,604 76.10 109,190 22.79 5,318 1.11 Debris 1,134,776 863,565 76.10 258,615 22.79 12,596 1.11 Household Hazard Waste 34,000 25,874 76.10 7,749 22.79 377 1.11 Sewer 11,839,353 9,009,748 76.10 2,698,189 22.79 131,417 1.11 Drainage 2,539,918 1,932,878 76.10 578,847 22.79 28,193 1.11 Water 357,916 272,374 76.10 81,569 22.79 3,973 1.11		662 791	318 140	48 00	344 651	52 00	-	0.00
Highway Zoning Signs1,0001,000100.00-0.00-0.00Shade Trees648,943648,943100.00-0.00-0.00Community Environment-76.101,114,50122.7954,2821.11Garbage4,890,3083,721,52476.101,114,50122.7954,2821.11Composting479,112364,60476.10109,19022.795,3181.11Debris1,134,776863,56576.10258,61522.7912,5961.11Household Hazard Waste34,00025,87476.107,74922.793771.11Sewer11,839,3539,009,74876.102,698,18922.79131,4171.11Drainage2,539,9181,932,87876.10578,84722.7928,1931.11Water357,916272,37476.1081,56922.793,9731.11Lighting3,336,4962,539,07376.10760,38722.7937,0351.11			-		,		-	
Shade Trees 648,943 648,943 100.00 - 0.00 - 0.00 Community Environment - - - 0.00 - 0.00 - 0.00 Garbage 4,890,308 3,721,524 76.10 1,114,501 22.79 54,282 1.11 Composting 479,112 364,604 76.10 109,190 22.79 5,318 1.11 Debris 1,134,776 863,565 76.10 258,615 22.79 377 1.11 Household Hazard Waste 34,000 25,874 76.10 7,749 22.79 377 1.11 Sewer 11,839,353 9,009,748 76.10 2,698,189 22.79 131,417 1.11 Drainage 2,539,918 1,932,878 76.10 578,847 22.79 28,193 1.11 Water 357,916 272,374 76.10 81,569 22.79 3,973 1.11 Lighting 3,336,496 2,539,073 76.10 <td< td=""><td></td><td>1.000</td><td>1.000</td><td></td><td>-</td><td></td><td></td><td></td></td<>		1.000	1.000		-			
Community EnvironmentGarbage4,890,3083,721,52476.101,114,50122.7954,2821.11Composting479,112364,60476.10109,19022.795,3181.11Debris1,134,776863,56576.10258,61522.7912,5961.11Household Hazard Waste34,00025,87476.107,74922.793771.11Sewer11,839,3539,009,74876.102,698,18922.79131,4171.11Drainage2,539,9181,932,87876.10578,84722.7928,1931.11Water357,916272,37476.1081,56922.793,9731.11Lighting3,336,4962,539,07376.10760,38722.7937,0351.11					-		-	
Garbage4,890,3083,721,52476.101,114,50122.7954,2821.11Composting479,112364,60476.10109,19022.795,3181.11Debris1,134,776863,56576.10258,61522.7912,5961.11Household Hazard Waste34,00025,87476.107,74922.793771.11Sewer11,839,3539,009,74876.102,698,18922.79131,4171.11Drainage2,539,9181,932,87876.10578,84722.7928,1931.11Water357,916272,37476.1081,56922.793,9731.11Lighting3,336,4962,539,07376.10760,38722.7937,0351.11		,	,					
Composting479,112364,60476.10109,19022.795,3181.11Debris1,134,776863,56576.10258,61522.7912,5961.11Household Hazard Waste34,00025,87476.107,74922.793771.11Sewer11,839,3539,009,74876.102,698,18922.79131,4171.11Drainage2,539,9181,932,87876.10578,84722.7928,1931.11Water357,916272,37476.1081,56922.793,9731.11Lighting3,336,4962,539,07376.10760,38722.7937,0351.11		4,890,308	3,721,524	76.10	1,114,501	22.79	54,282	1.11
Debris1,134,776863,56576.10258,61522.7912,5961.11Household Hazard Waste34,00025,87476.107,74922.793771.11Sewer11,839,3539,009,74876.102,698,18922.79131,4171.11Drainage2,539,9181,932,87876.10578,84722.7928,1931.11Water357,916272,37476.1081,56922.793,9731.11Lighting3,336,4962,539,07376.10760,38722.7937,0351.11	Composting							
Sewer11,839,3539,009,74876.102,698,18922.79131,4171.11Drainage2,539,9181,932,87876.10578,84722.7928,1931.11Water357,916272,37476.1081,56922.793,9731.11Lighting3,336,4962,539,07376.10760,38722.7937,0351.11	Debris		863,565	76.10	258,615	22.79		1.11
Drainage2,539,9181,932,87876.10578,84722.7928,1931.11Water357,916272,37476.1081,56922.793,9731.11Lighting3,336,4962,539,07376.10760,38722.7937,0351.11	Household Hazard Waste	34,000	25,874	76.10	7,749	22.79	377	1.11
Water 357,916 272,374 76.10 81,569 22.79 3,973 1.11 Lighting 3,336,496 2,539,073 76.10 760,387 22.79 37,035 1.11	Sewer	11,839,353	9,009,748		2,698,189		131,417	
Lighting 3,336,496 2,539,073 76.10 760,387 22.79 37,035 1.11	5							
Total 25,924,613 19,697,723 5,953,699 273,192				76.10		22.79		1.11
	lotal	25,924,613	19,697,723		5,953,699		273,192	

Appendix C

	Total	Residential	%	Commercial	<u>%</u>	Open Land	<u>%</u>
Other	<u></u>		<u></u>		<u></u>		<u></u>
Town of Amherst							
General							
State Retirement	1,766,000	1,425,162	80.70	316,114	17.90	24,724	1.40
Police and Fire Retirement	2,940,875	2,373,286	80.70	526,417	17.90	41.172	1.40
Unemployment	15,000	12,105	80.70	2,685	17.90	210	1.40
Medical Insurance	4,901,355	3,955,393	80.70	877,343	17.90	68,619	1.40
Workman's Compensation	332,750	268,529	80.70	59,562	17.90	4,659	1.40
Liability Insurance	300,000	242,100	80.70	53,700	17.90	4,200	1.40
Other Employee Benefits	2,270,526	1,832,314	80.70	406,424	17.90	31,787	1.40
Part Town	2,210,020	1,002,011	00.70	100,121	11.00	01,101	1.10
State Retirement	225,500	181,979	80.70	40.365	17.90	3,157	1.40
Workman's Compensation	28,000	22,596	80.70	5,012	17.90	392	1.40
Medical Insurance	440,000	355,080	80.70	78,760	17.90	6,160	1.40
Social Security	221,444	178,705	80.70	39,638	17.90	3,100	1.40
Community Environment	221,444	170,705	00.70	39,030	17.90	3,100	1.40
State Retirement	110 000	88,770	80.70	19,690	17.90	1,540	1.40
Workmen's Compensation	110,000	16,140	80.70	3,580	17.90	280	1.40
1	20,000	,	80.70	,	17.90	200 617	1.40
Medical Insurance	44,100	35,589		7,894		-	-
Social Security	112,649	90,908	80.70	20,164	17.90	1,577	1.40
Highway	405 000	075 055	00 70	00.005	47.00	0 540	4 40
State Retirement	465,000	375,255	80.70	83,235	17.90	6,510	1.40
Workers Comp	290,400	234,353	80.70	51,982	17.90	4,066	1.40
Medical Insurance	920,000	742,440	80.70	164,680	17.90	12,880	1.40
Social Security	300,588	242,575	80.70	53,805	17.90	4,208	1.40
Lighting	24,478	19,754	80.70	4,382	17.90	343	1.40
Fire Protection							
Workers Comp	86,129	69,506	80.70	15,417	17.90	1,206	1.40
Sewer							
State Retirement	555,000	447,885	80.70	99,345	17.90	7,770	1.40
Social Security	396,997	320,377	80.70	71,062	17.90	5,558	1.40
Workers Comp	141,400	114,110	80.70	25,311	17.90	1,980	1.40
Medical Insurance	830,500	670,214	80.70	148,660	17.90	11,627	1.40
Drainage	544,174	439,148	80.70	97,407	17.90	7,618	1.40
Water							
State Retirement	1,500	1,211	80.70	269	17.90	21	1.40
Social Security	1,500	1,211	80.70	269	17.90	21	1.40
Medical Insurance	2,490	2,009	80.70	446	17.90	35	1.40
Total	18,288,355	14,758,702		3,273,616		256,037	
Interfund Transfers							
Town of Amherst							
General	125,000	95,125	76.10	28,488	22.79	1,388	1.11
Part Town	25,000	19,025	76.10	5,698	22.79	278	1.11
Community Environment	25,000	19,025	76.10	5,698	22.79	278	1.11
Highway	180,000	136,980	76.10	41,022	22.79	1,998	1.11
Sewer	1,538,000	1,170,418	76.10	350,510	22.79	17,072	1.11
Drainage	690,000	525,090	76.10	157,251	22.79	7,659	1.11
Water	60,000	45,660	76.10	13,674	22.79	666	1.11
Total	2,643,000	2,011,323	10.10	602,340	22.70	29,337	
-	2,0 10,000	2,011,020		002,040		20,007	

Appendix C

	Total	Residential	<u>%</u>	Commercial	<u>%</u>	Open Land	<u>%</u>
Debt Service							_
Town of Amherst							
General	3,545,135	2,697,848	76.10	807,936	22.79	39,351	1.11
Part Town	1,200	913	76.10	273	22.79	13	1.11
Community Environment	382,000	290,702	76.10	87,058	22.79	4,240	1.11
Highway	347,000	264,067	76.10	79,081	22.79	3,852	1.11
Sewer	5,102,015	3,882,633	76.10	1,162,749	22.79	56,632	1.11
Drainage	1,468,150	1,117,262	76.10	334,591	22.79	16,296	1.11
Water	338,000	257,218	76.10	77,030	22.79	3,752	1.11
Total	11,183,500	8,510,644		2,548,720		124,137	
Education							
Amherst CSD	38,781,563	38,781,563	100.00	-	0.00	-	0.00
Sweet Home CSD	48,610,857	48,610,857	100.00	-	0.00	-	0.00
Williamsville CSD	122,412,138	122,412,138	100.00	-	0.00	-	0.00
Total	209,804,558	209,804,558		-		-	
Other Governments							
Village of Williamsville	2,699,584	1,935,332	71.69	732,127	27.12	32,124	1.19
County of Erie	252,252,947	228,793,423	90.70	21,946,006	8.70	1,513,518	0.60
Total	254,952,531	230,728,755		22,678,134		1,545,642	
Total Expenditures	572,642,047	523,847,739		45,899,999		2,894,309	